

# COMMUNITY PROFILE

**APRIL 2014** 

# **AREA F OVERVIEW:**

Area F is located at the north end of Shuswap Lake. It includes the communities of Scotch Creek, Celista, Lee Creek, Magna Bay, Anglemont and Seymour Arm, and is one of the most rural areas in the Shuswap. These communities have small year-round populations with many additional summer-based residents.

A rural lifestyle combined with an extensive array of outdoor recreation activities based around proximity to both Shuswap Lake and various mountains/trails is predominant throughout this area.

Seymour Arm is the smallest and northernmost community in Area F. The community is located in a remote area without access to utilities or other community infrastructure. Residents live in an off-the-grid setting and rely on each other for support in maintaining their properties/infrastructure.

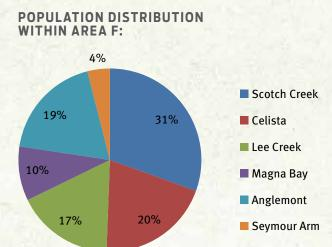




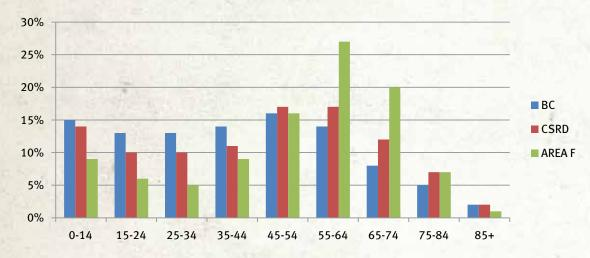


# **POPULATION:**

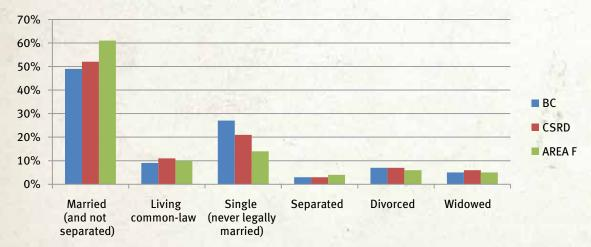
	BC	CSRD	Area F
Population in 2011	4,400,057	50,512	2,368
Population in 2006	4,113,487	50,141	2,731
2006-2011 Population Change (%)	7.0%	0.07%	-13.3%



TOTAL POPULATION BY AGE GROUPS (% DISTRIBUTION):

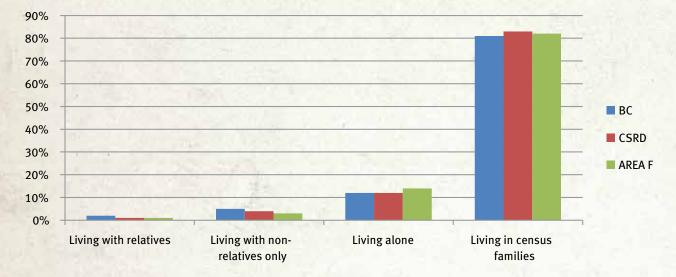


# TOTAL POPULATION BY MARITAL STATUS (% DISTRIBUTION):



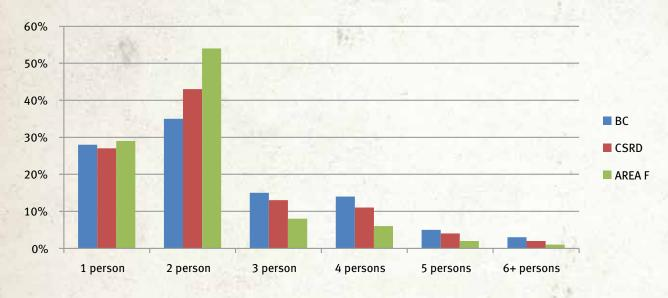
15-14 11-23





# TOTAL POPULATION BY LIVING SITUATION (% DISTRIBUTION):

#### HOUSEHOLD SIZE (% DISTRIBUTION):

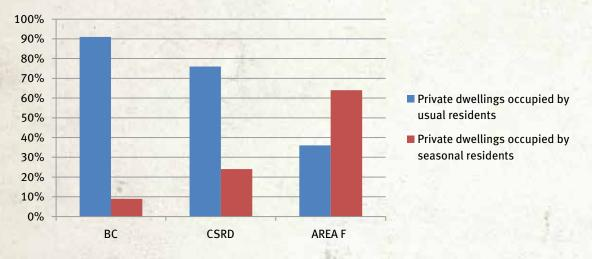


189 A. C. -



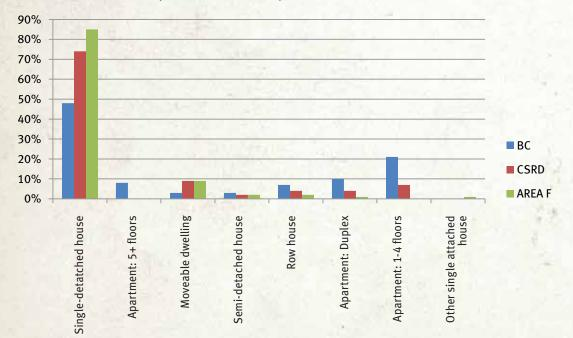
# **REAL ESTATE:**

Real Estate Listings/Multiple Listings Service (residential and commercial): www.MLS.ca Okanagan Mainline Real Estate Board: www.OMREB.com BC Assessment: www.BCAssessment.ca



#### YEAR-ROUND vs. SEASONAL DWELLINGS (% DISTRIBUTION):

#### **TYPES OF DWELLINGS (% DISTRIBUTION):**



14/10



CSRD Area F Director: Larry Morgan: LMorgan@CSRD.bc.ca

Local Member of Legislative Assembly (provincial representative): Greg Kyllo: www.GregKyllo.com

Local Member of Parliament (federal representative): Colin Mayes: www.ColinMayes.ca

SHUSWAP

### **INDUSTRY:**

Primary industry within Area F is tourism, with the addition of some small/light industrial operations. Logging and other forestry activities have diminished in recent years but are still active at a smaller scale. Agricultural operations are present throughout the area ranging from small plot farms to larger scale commercial operations.

Construction trades are also well represented in the area and support an active seasonal home building and maintenance industry.

#### **TOP 5 INDUSTRIES IN AREA F**

- 1. Retail
- 2. Accommodations
- 3. Food Services
- 4. Construction
- 5. General Services

## **RAILWAY INFO:**

Canadian Pacific Railway: www.CPR.ca Canadian National Railway: www.CN.ca

#### DISTANCE TO OTHER MAJOR CENTRES:

#### FROM SCOTCH CREEK

Salmon Arm:	60 km	www.SalmonArm.ca
Revelstoke:	164 km	www.CityofRevelstoke.com
Vernon:	121 km	www.Vernon.ca
Kelowna:	174 km	www.Kelowna.ca
Kamloops:	85 km	www.City.Kamloops.bc.ca
Calgary:	571 km	www.Calgary.ca
Vancouver:	435 km	www.Vancouver.ca
Chase:	28.1 km	www.Chasebc.ca

#### **NEARBY AIRPORTS:**

#### FROM SCOTCH CREEK

Kamloops Regior	al			
Airport (YKA):	95.7 km	www.KamloopsAirport.com		
Kelowna International				
Airport (YLW)	163 km	www.KelownaAirport.com		

## **CLOSEST DEEP WATER PORTS:**

Port Metro	/ancouver
City:	Vancouver
Distance	437 km
Type:	Ocean
Website:	www.PortMetroVancouver.com

Prince Rupert Port AuthorityCity:Prince RupertDistance1,322 kmType:OceanWebsite:www.RupertPort.com



Interior Health Authority: www.InteriorHealth.ca

CHIISWAP

#### **EDUCATION:**

North Okanagan-Shuswap School District No. 83: www.SD83.bc.ca

Okanagan College: www.Okanagan.bc.ca

# **AREA F AMMENITIES:**

Area F is home to a wide array of recreation and tourism based amenities. Many are concentrated around lake activities, but numerous parks and trails can also be found in inland areas. The Sockeye Salmon Run is an international draw to the area, and helps to extend the busy summer tourism market into the fall.

An assortment of golf courses, marinas, resorts, community halls, art studios and restaurants/cafes are open during peak season and add to the long list of amenities in Area F.

#### **AREA F ACTIVITIES HIGHLIGHTS**

Number of parks and trail areas: 21

Shuswap Tourism: www.ShuswapTourism.ca Shuswap Trail Alliance: www.ShuswapTrails.com Shuswap Wineries: www.ShuswapWineries.ca Shuswap Groove: www.ShuswapGroove.com **COMMUNITY LINKS:** 

North Shuswap Community Association: www.NorthShuswapCommunityHall.ca

North Shuswap Historical Society: www.NorthShuswapHistory.ca

North Shuswap Kicker (local newspaper): www.**Kicker.ca** 

North and South Shuswap Community Resources: www.NSSCR.ca

Seymour Arm Community Association (Seymour Arm): www.SeymourArm.net

## **REGIONAL RESOURCES:**

Columbia Shuswap Regional District: www.CSRD.bc.ca Shuswap Economic Development: www.ShuswapEcDev.ca Shuswap Tourism: www.ShuswapTourism.ca Shuswap Trail Alliance: www.ShuswapTrailAlliance.com Okanagan Regional Library: www.ORL.bc.ca Shuswap Community Foundation: www.ShuswapFoundation.ca Community Futures-Shuswap: www.FutureShuswap.com Shuswap Groove: www.ShuswapGroove.com



SHUSWAP

Shuswap Nation Tribal Council www.ShuswapNation.org

Adams Lake Indian Band Chief Robin Billy Reserve land in SED Region: Salmon Arm & CSRD Area F www.AdamsLakeBand.org

Little Shuswap Lake Indian Band Chief Oliver Arnouse Reserve land in SED Region: CSRD Area C & CSRD Area F www.LSLIB.com

Neskonlith Indian Band Chief Judy Wilson Reserve land in SED Region: Salmon Arm www.Neskonlith.org

Splatsin First Nation Chief Wayne Christian Reserve land in SED Region: CSRD Area D & CSRD Area E www.Splatsin.ca